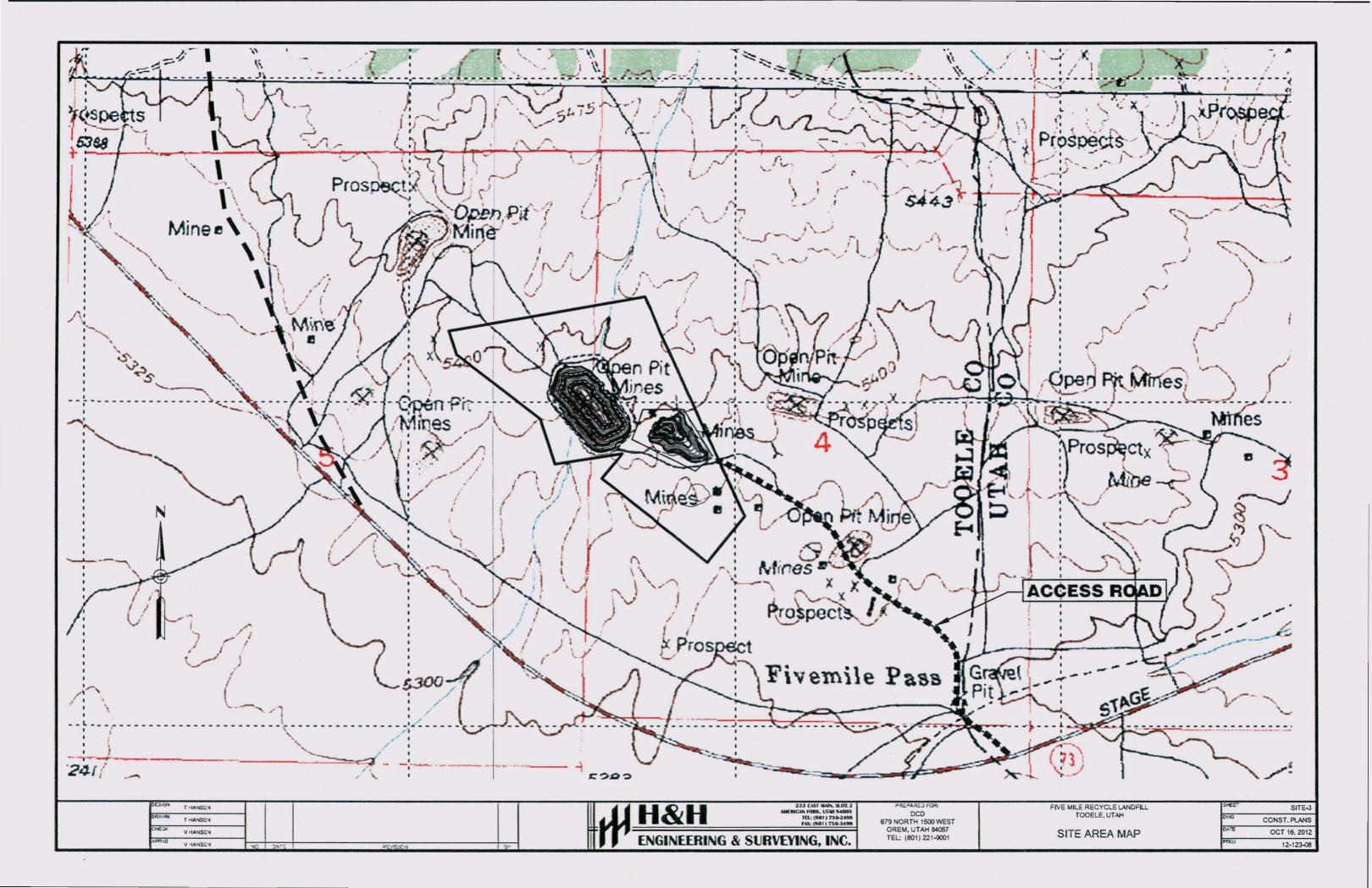
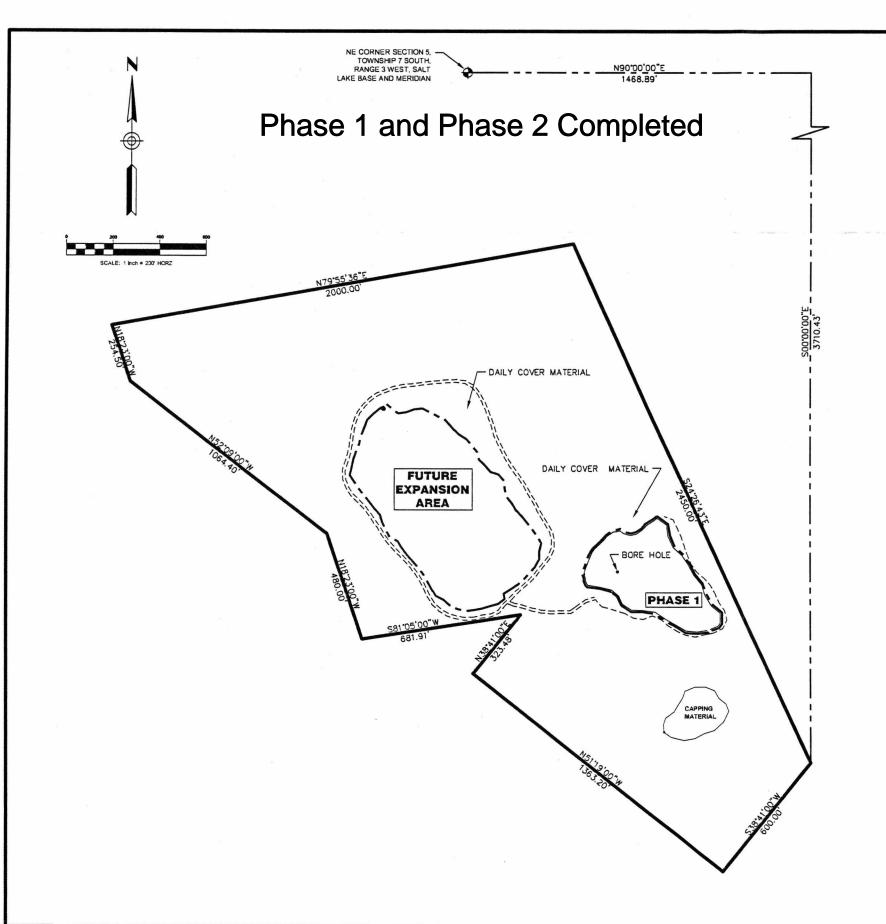
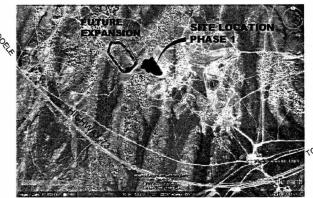
Attachment 1 – Design and Construction

APPENDIX G

Site Maps and Design Details







VICINITY MAP NOT TO SCALE

OVERALL SITE BOUNDARY

Beginning at the common corner No. 3 Spotted Fawn Fire Clay, Corner No. 4 Little Roena Fire Clay (4-7015-LS) and Corner No. 1 Little Sam Fire Clay (1-7202-LS), said point being 1468.89 feet East and 3710.43 feet South from the Northeast Corner of Section 5, Township 7 South, Range 3 West, Salt Lake Base and Meridian (Basis of Bearing being South 38 degrees 41 minutes West, a distance of 600 feet between the common Corner No. 3 Spotted Fawn Fire Clay, Corner No. 4 Little Roena Fire Clay (4-7015-LS) and Corner No. 1 Little Sam Fire Clay (1-7202-LS), and corner No 4 Spotted Fawn Fire Clay); running thence along the Southerly line of Spotted Fawn Fire Clay, South 38 degrees 41 minutes 00 seconds West to the Corner No. 4 Spotted Fawn Fire Clay, a distance of 600.0 feet; thence along the Westerly line of Spotted Fawn Fire clay, North 51 degrees 19 minutes 00 seconds West to the Corner No. 1 Spotted Fawn Fire Clay, a distance of 1363.20 feet; thence along the Northerly line of Spotted Fawn Fire Clay, North 38 degrees 41 minutes 00 Seconds East, a distance of 323.485 feet to a point on the southerly line of Sterling; thence along said Southerly line south 81 degrees 05 minutes 00 seconds West, a distance of 681.908 feet to the Corner No. 4 Cincinatti; thence along the Westerly line of Cincinatti North 18 degrees 23 minutes 00 seconds West, a distance of 480.00 feet to the Corner No. 1 Union; thence along the Southerly line of Union, South 81 degrees 05 minutes West a distance of .30 feet to the Corner No. 2 Union, thence along the boundary line of Union, North 52 degrees 09 minutes 00 seconds West, a distance of 1064.40 feet to the Corner No. 3 Union; thence along the Westerly line of Union North 18 degrees 23 minutes 00 seconds West to the Corner No. 3 Union, a distance of 254.50 feet, thence North 79 degrees 55 minutes 36 seconds East 2000.00 feet; thence South 24 degrees 26 minutes 43 seconds East 2450.00 feet to the point of beginning.

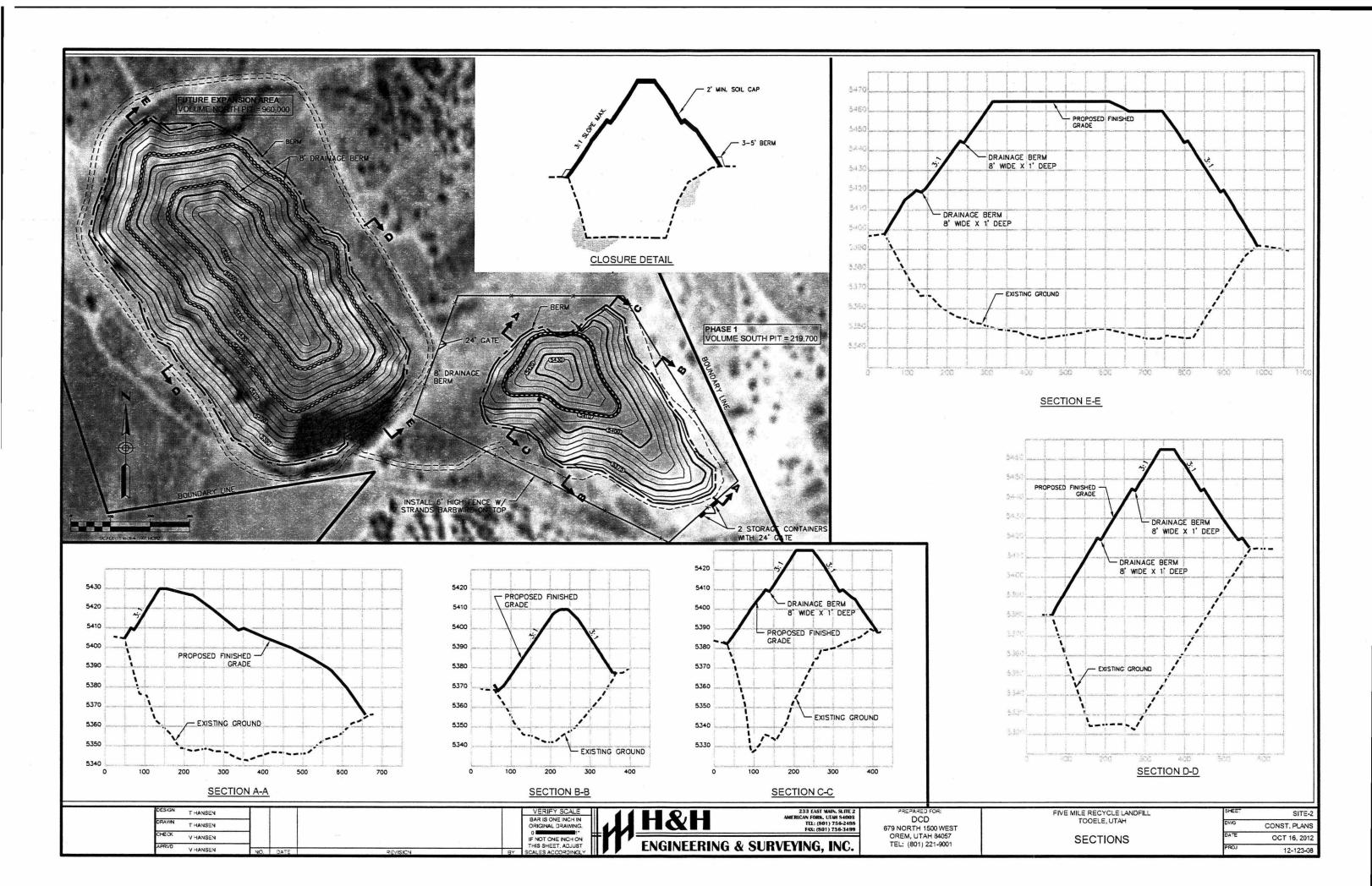
Containing 84.064 Acres, or 3,661,808 Square Feet

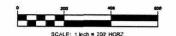
DESIGN	THANSEN				T	VERIFY SCAL
DRAWN	THANSEN			· · · · · · · · · · · · · · · · · · ·		ORIGINAL DRAWIN 0 IF NOT ONE INCH (
CHECK	V HANSEN					
APRVD	V HANSEN	NO.	DATE	REVISION	BY	THIS SHEET, ADJU

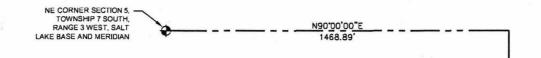


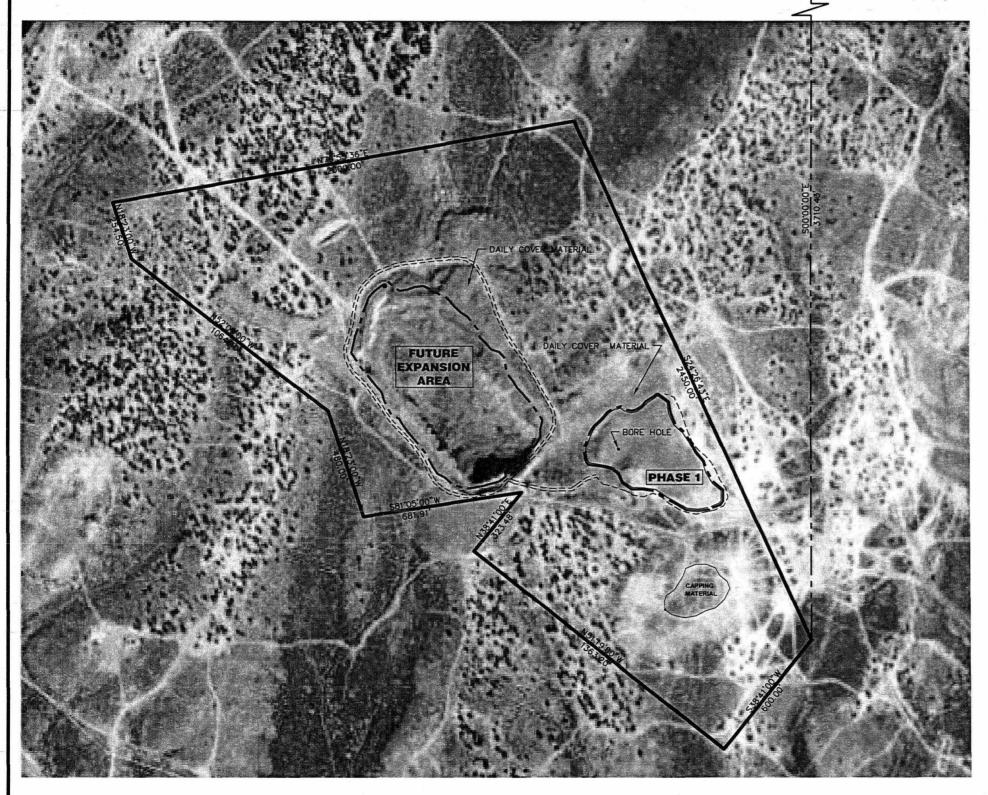
DUNN CONSTRUCTION 679 NORTH 1500 WEST OREM, UTAH 84057 TEL: (801) 221-9001

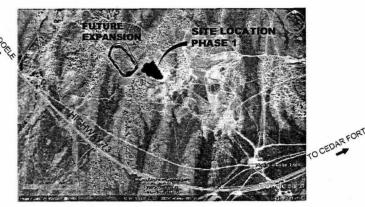
FIVE MILE RECYCLE LANDFILL	SHEET	SITE-1		
TOOELE, UTAH	DV/G	CONST. PLANS		
OVERALL SITE BOUNDARY	DATE	OCT 16, 2012		
	PROJ	12-123-08		











VICINITY MAP NOT TO SCALE

OVERALL SITE BOUNDARY

Beginning at the common corner No. 3 Spotted Fawn Fire Clay, Corner No. 4 Little Roena Fire Clay (4-7015-LS) and Corner No. 1 Little Sam Fire Clay (1-7202-LS), said point being 1468.89 feet East and 3710.43 feet South from the Northeast Corner of Section 5, Township 7 South, Range 3 West, Salt Lake Base and Meridian (Basis of Bearing being South 38 degrees 41 minutes West, a distance of 600 feet between the common Corner No. 3 Spotted Fawn Fire Clay, Corner No. 4 Little Roena Fire Clay (4-7015-LS) and Corner No. 1 Little Sam Fire Clay (1-7202-LS). and corner No 4 Spotted Fawn Fire Clay); running thence along the Southerly line of Spotted Fawn Fire Clay, South 38 degrees 41 minutes 00 seconds West to the Corner No. 4 Spotted Fawn Fire Clay, a distance of 600.0 feet; thence along the Westerly line of Spotted Fawn Fire clay, North 51 degrees 19 minutes 00 seconds West to the Corner No. 1 Spotted Fawn Fire Clay, a distance of 1363.20 feet; thence along the Northerly line of Spotted Fawn Fire Clay, North 38 degrees 41 minutes 00 Seconds East, a distance of 323.485 feet to a point on the southerly line of Sterling; thence along said Southerly line south 81 degrees 05 minutes 00 seconds West, a distance of 681.908 feet to the Corner No. 4 Cincinatti; thence along the Westerly line of Cincinatti North 18 degrees 23 minutes 00 seconds West, a distance of 480.00 feet to the Corner No. 1 Union; thence along the Southerly line of Union, South 81 degrees 05 minutes West a distance of .30 feet to the Corner No. 2 Union, thence along the boundary line of Union, North 52 degrees 09 minutes 00 seconds West, a distance of 1064.40 feet to the Corner No. 3 Union; thence along the Westerly line of Union North 18 degrees 23 minutes 00 seconds West to the Corner No. 3 Union, a distance of 254.50 feet, thence North 79 degrees 55 minutes 36 seconds East 2000.00 feet; thence South 24 degrees 26 minutes 43 seconds East 2450.00 feet to the point of beginning.

Containing 84.064 Acres, or 3,661,808 Square Feet

APRVU	V HANSEN	NO.	DATE	REVISION		
APRVD	T IANGE.			We will be a street and the second		
CHECK	V HANSEN		1	As I to the second of the second		
DRAWN	THANSEN					
DESIGN	THANSEN			=		

ORIGINAL DRAWING.

0 THIS SHEET, ADJUST

ENGINEERING & SURVEYING, INC.

PREPARED FOR: DCD 679 NORTH 1500 WEST OREM, UTAH 84057 TEL: (801) 221-9001

FIVE MILE RECYCLE LANDFILL

SITE-1 CONST. PLANS OCT 16, 2012 OVERALL SITE BOUNDARY 12-123-08

Phase 2A - Revised Phase 2

Below (Figure 3) shows the Phase 2A currently being filled and approaching capacity. Currently the cap is 95% complete.



Figure 3- Phase 2A

Master Plan for Future Expansion

The exhibit below (Figure 2) is a phasing plan for future expansions. Phase 1 Cell (closed) is to be enveloped by Phase 3 in the future.

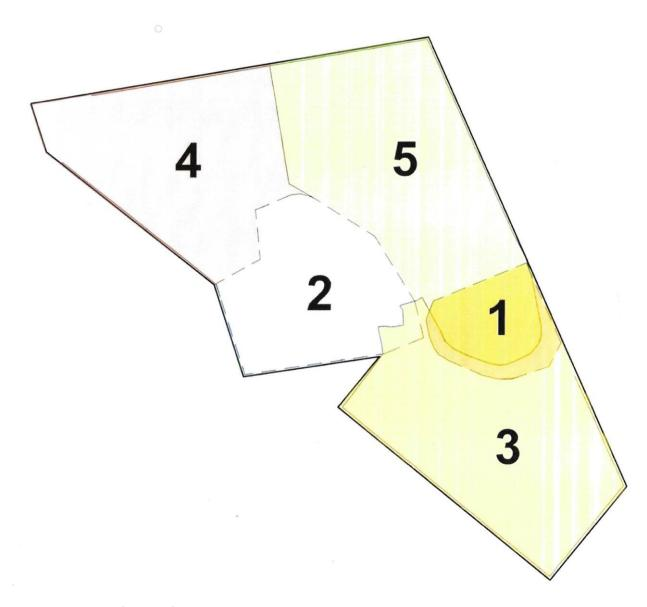


Figure 2 - Master Phasing Plan

Phase 3A – Plan and Cross Section

Current Phase

Phase 3A (Figure 4) will increase the trash capacity by approximately 635,000 cubic yards of additional storage.

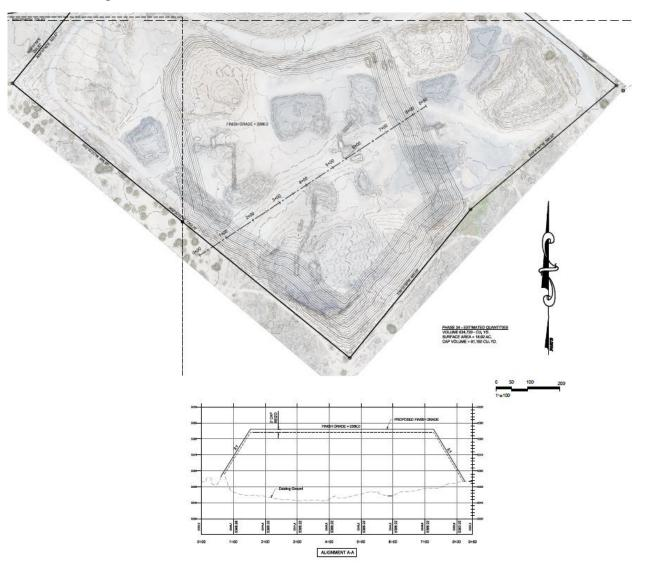


Figure 4 - Phase 3A Plan and Cross Section View

